

Photo: Marc Lester, ADN

GIS and a Housing First Approach to Solving Homelessness in Anchorage

Tina Miller, Nancy Burke, Sergeant Jennifer Haywood, & Officer Sally Jones

Overview

- Policy: Housing First to Scale
- Technical Solution: Suite of ESRI applications
- Stories from the Front Lines



Policy: Housing First to scale

Federally defined Geographic Area	Total Population	One-day 2017 count of homeless persons	Rate per 10,000 Population
Municipality of Anchorage	299,037	1,128	37.7
Alaska Balance of State	440,791	717	16.3
Comparison to Western Cities and U.S. Total			
Ada County (Boise, ID)	444,028	833	18.8
Denver Metro Area (CO)	3,117,539	5,116	16.4
Multnomah County (Portland, OR)	799,766	4,177	52.2
Salt Lake County (UT)	1,121,354	2,047	18.3
Spokane County (WA)	499,072	1,090	21.8
U.S. Total (2016 counts)	324,118,787	549,928	17.0

Sources: U.S. Census population estimate (2016); Alaska Department of Labor and Workforce Development (2016) Point in Time Counts reported by Continuum of Care areas in selected geographic areas; U.S. total count (2016)

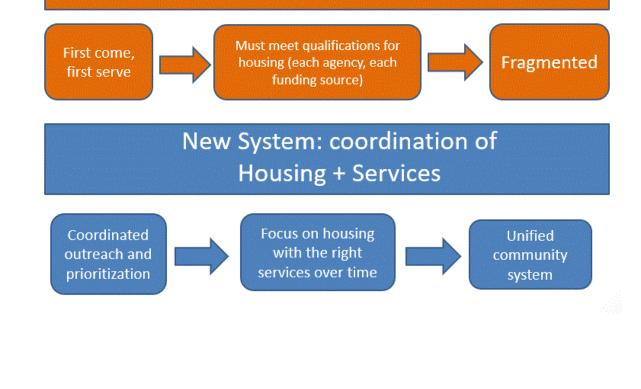
Policy: Housing First to scale - Fix Process

By Name List of Homeless Individuals (Coordinated Entry)

- Demographic Surveys
- Illegal Camping
- Outreach and Shelter Capacity

Appropriate housing Monitoring of services

Old System – silos and disconnected



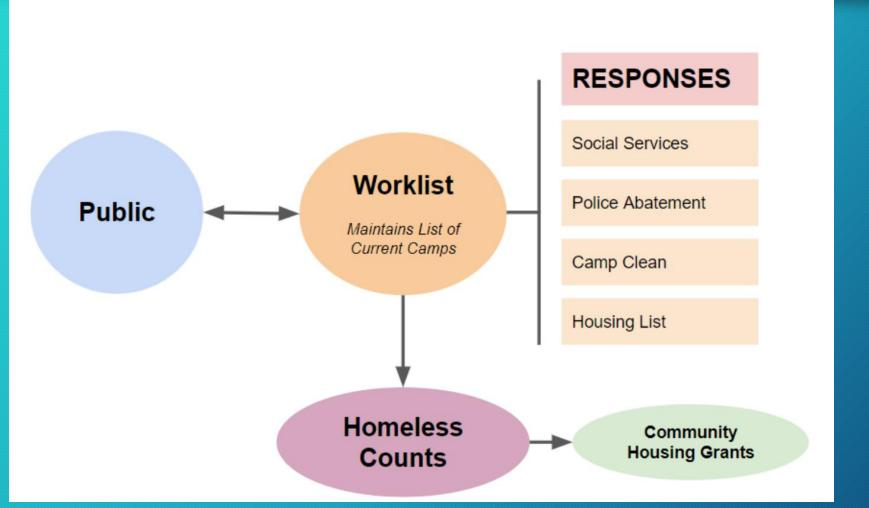
Overarching Goal: Decrease time from first encounter to housing



Tyson Elem wooded area -theres an entrance down the hill before you get to the hill. Also several tents in the wooded area w of Richmon/Myer can be seen from Mt View Dr O'Malley/old Seward - just west of O'Malley Centennial Parks space 29 Campbell creek - east of Tudor/Piper marked by flagger tape Old Seward and Sportsman's warehouse Davis Snow Dump - seen by glenn hwy Peggys Café 24/miller down the embakment -cardboard box with trash and sleeping itmes MLK/Elmore - by beaver creek and past bridge then east of East of 88/Northwood expires 14 April - posted Boston Debarr east of locked gate expires 14 April - posted Totem theater - south of open field expires 14 April - posted

we posted several camps - mostly by the A St tunnel area.

Solution: Suite of Requirements

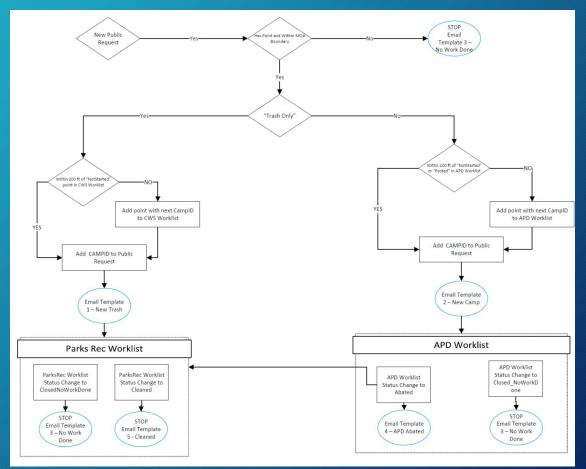


Mapping Connections: Figured out the Logic

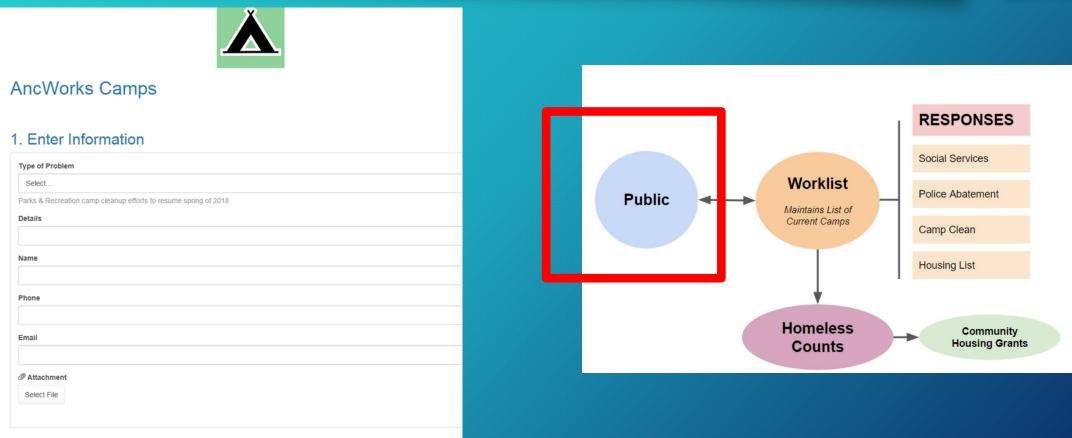
- Figured out the Logic
- Used the Right Tools & Automated
- Multiple Applications, Multiple Roll-outs
- Listened!







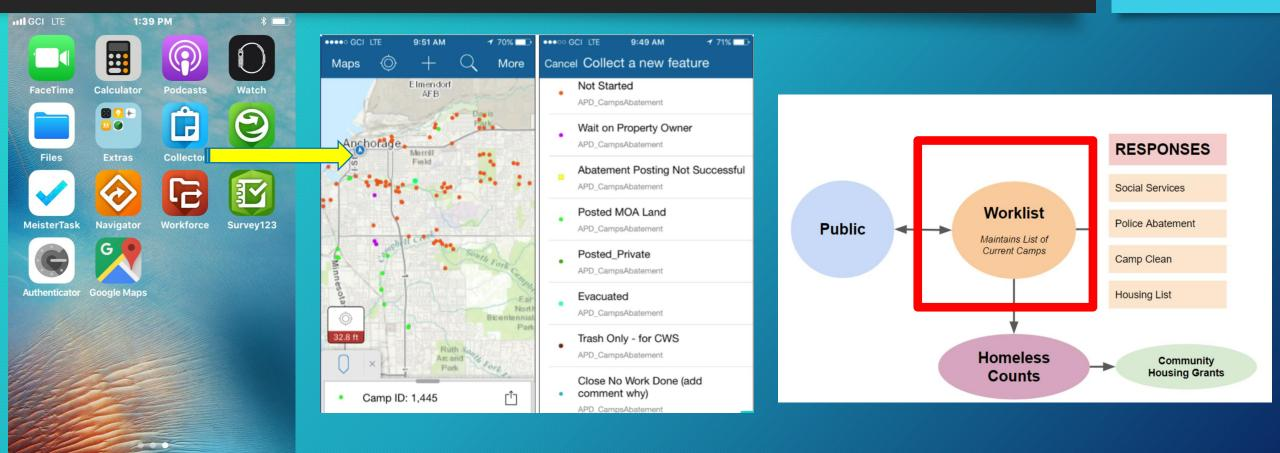
Geoform: Crowdsourced Reporting



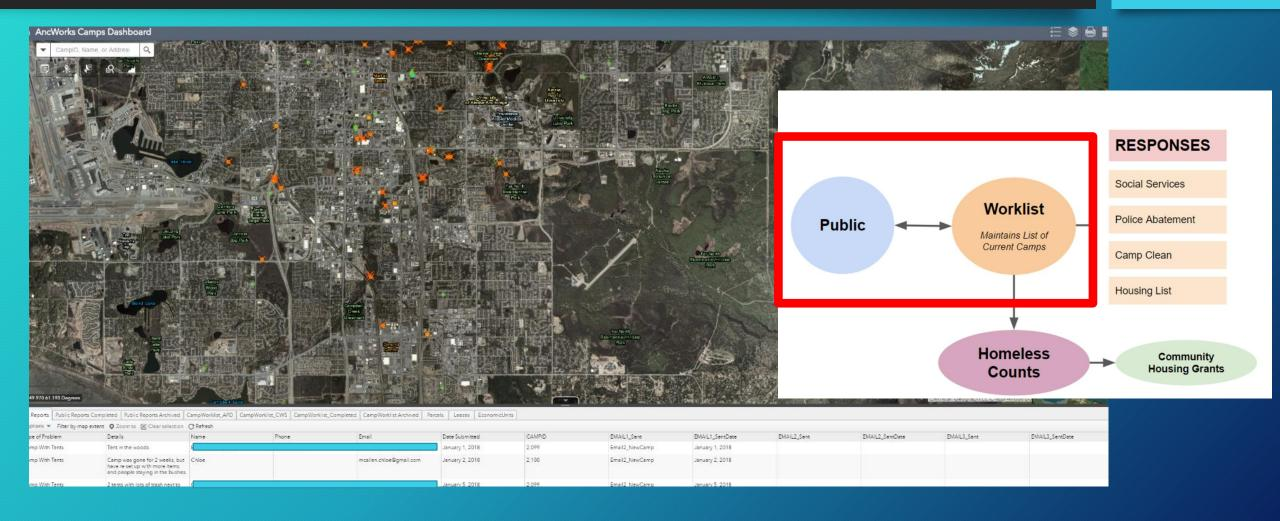
2. Select Location

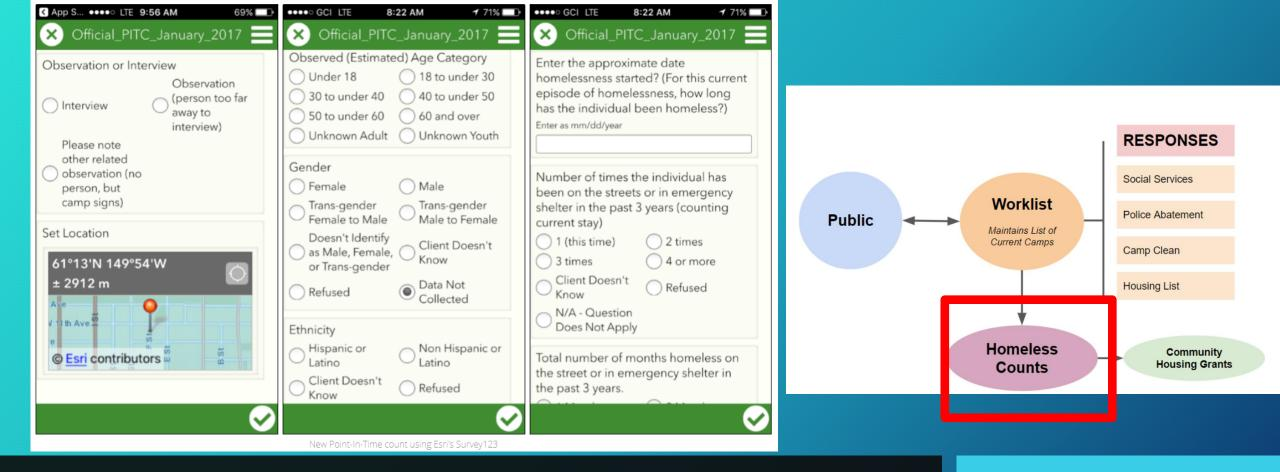
Specify the location for this entry by clicking/tapping the map or by using one of the following options

Collector: Department Worklists

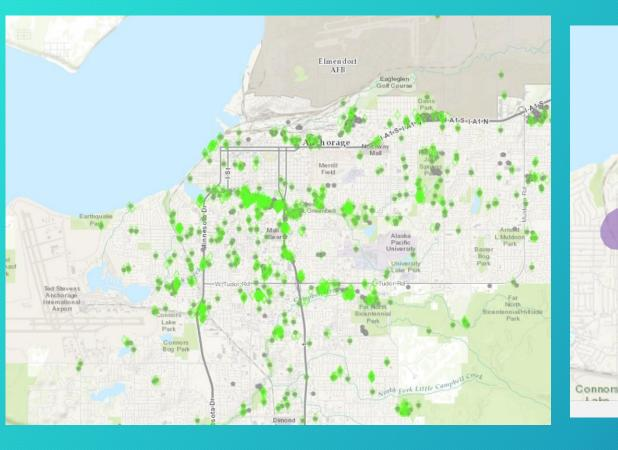



Office Dashboard using WebApp Builder

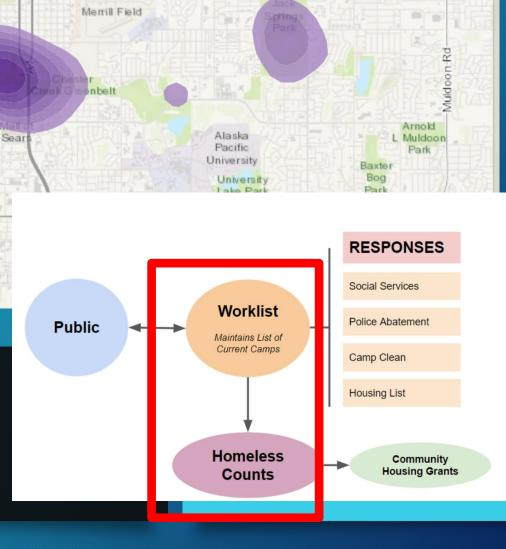




Survey123: Homeless Counts







Russian

Anchorage

-W-Tudor-Rd-

Tthway Mall A3 ____Δ

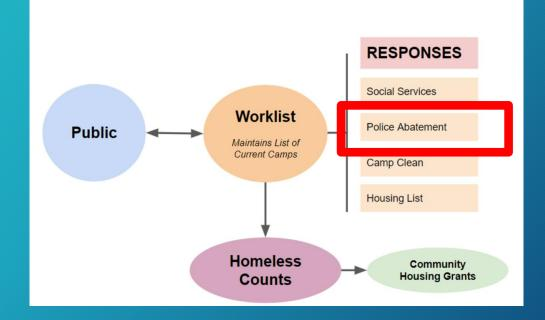




Still Evolving...

Photo: Lauren Holmes, ADN 2016





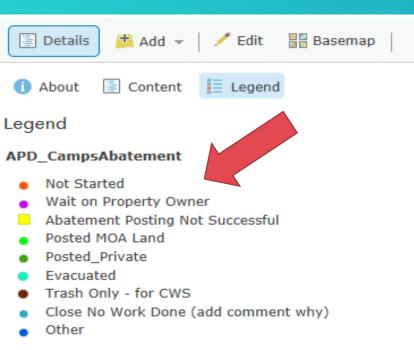
Responses

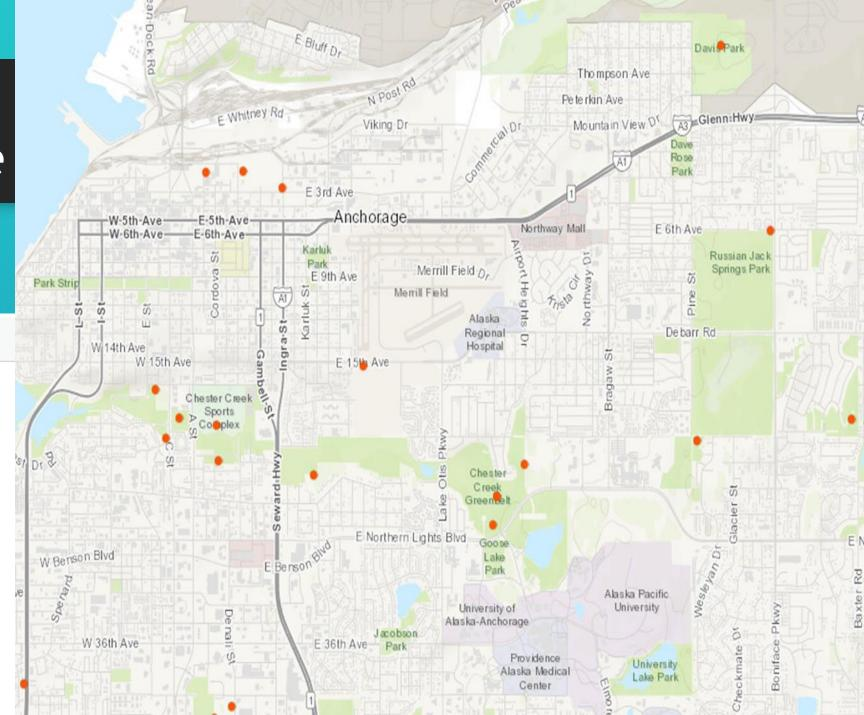
Stories from the Front Lines



	9													
	Report No	Disposition	Origin		Call Type CAMP		Priority 6	An		Rep Dist 05C1P	Dispatch	Area		Area E
		Cross Street	0.000		Apartment		City	Мар	Coordinates	00021	-		o Flag?	
		TIKISHLA PARK 20					ANC	016	571119 02631472			?		
		Received Time		Entry Time	15.10.26				Entry 1367	DSN		atch DSN		
	Discussion Trans	15:35:27 Enroute Time		01/01/2016	On Scene OK Time		Arrival D		1367 Arrival		Cleared Date		Cleared Time	
	Dispatch Time 15:43:52	01/01/2016 15	:43:52		Un Scene UK Time		01/01/		15:43		01/01/2016		15:44:01	
	V 1	Assignment 1	DSN 2	Assi	gnment 2		DSN 3		ssignment 3		DSN 4	Assignment 4		
									-			_		
	In Prog	press?	Origin	# Prior Calls		Act Catch Up?			Premise Hazard?			Flag	Ov Flag	
				1	-						0			
Name		Address						Phone No						
Status Service Record														
A														
Status Date/Time			Operator DSN		27	Terminal ID			Status Segment			Report N	0	
01/01/2016 15:40:36			1367			CT02			ENTRY					
TEXT:TENT BTWN ALDER DR & D	AVENPORT BALL F	IIELDS, S OF 20TH, N OF PAVED			E CT TRAILHEAD GO W		AND BEAR RIG	HT (WHICH			TO THE FIRST SINGLE			
Status Date/Time 01/01/2016 15:40:36			Operator DSN 1367			Terminal ID CT02			Status Segment PRIOR			Report N	0	
	25 (20 14005)		1307			0102			PRIOR					
AP SECURE YESTERDAY @ 09:49: Status Date/Time	35 (28 MORE)		Operator DSN			Terminal ID			Status Segment			Report N		
01/01/2016 15:41:26			1367			CT02			SUPP			Acport re	0	
TEXT: (SOUTH), ACROSS A GRASS	Y AREA TO THE TR	EES, AND IN ABOUT 50 FT, TEN		GHT) SIDE.										
Status Date/Time			Operator DSN			Terminal ID			Status Segment			Report N	0	
01/01/2016 15:42:54			26286			DIS1			HOLD					
Status Date/Time			Operator DSN			Terminal ID			Status Segment			Report N	o	
01/01/2016 15:43:52			26286			DIS1			DISP-ONS					
REOPEN														
Status Date/Time 01/01/2016 15:44:01			Operator DSN 26286			Terminal ID DIS1			Status Segment CLEAR			Report N	D	
//			20280			UIST			CLEAR					
REOPEN C Status Date/Time			Operator DSN			Terminal ID			Chat and Charles			Dec 1		
01/01/2016 15:44:01			26286			DIS1			Status Segment CLOSE			Report N	D	
REOPEN C														
Status Date/Time			Operator DSN			Terminal ID			Status Segment			Report N	0	
01/01/2016 15:49:16			1367			CT02			MISC			risport re	-	

Collector App: Camps at a Glance





Stories from the Front Lines

Active Camp



Outreach



Photo: Bob Hallinen ADN 2017

Conclusion

- Policy: Housing First to Scale
- Technical Solution: Suite of ESRI applications
- Successes from the Front Lines



Mayor Berkowitz during homeless outreach

Questions?

MillerCS@muni.org BurkeNi@muni.org

